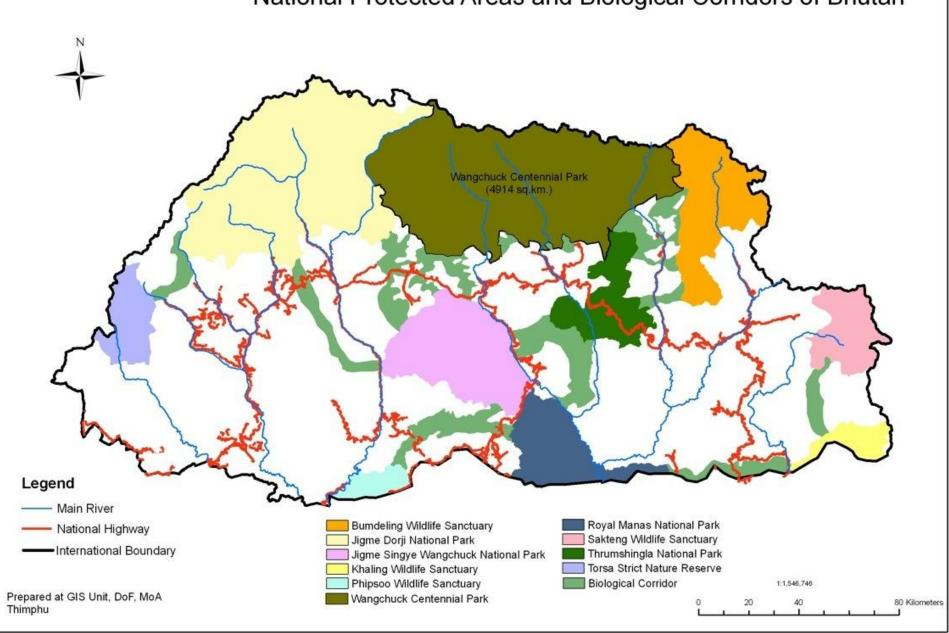
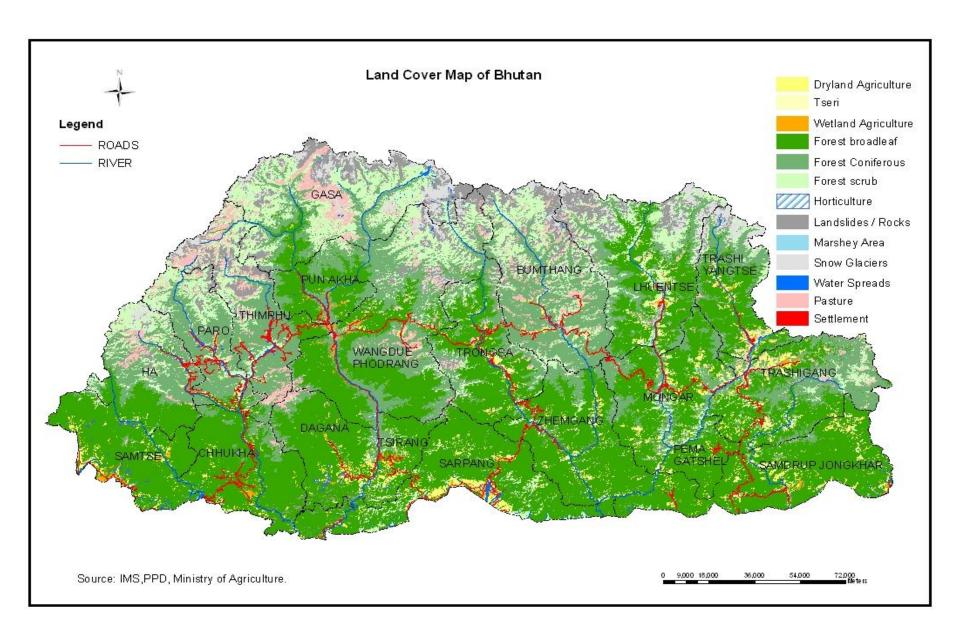


Is wildlife in Bhutan overprotected?

National Protected Areas and Biological Corridors of Bhutan





Land Cover (source: NSSC, 2012)

Land cover type	Area (sq.km)	Area (%)
Forest with tree cover	27,053	70.46
Cultivated agriculture	1,125	2.93
Built up area	62	0.16
Non-built up area	3	0.01
Barren	1,230	3.20
Degraded	206	0.54
Meadows	1,575	4.10
Shrubs	4,005	10.43
Marshy areas	3	0.01
Snow cover	2,854	7.43
Water bodies	277	0.72
Total (country)	38,394	100.00
















...but forests are also not only for wildlife conservation purpose


- Rivers for Hydropower
- Medicinal plants
- Alternative source of food
- Tourism
- Recreation
- etc



- Crop/livestock loss
- Crop guarding
- Rural-urban migration
- Feminisation of farms
- High labour cost in rural areas
- Agricultural land left fallow











Can Bhutan strike a balance?



THANK YOU